

© Hitchins (Hatfield) Ltd 1987

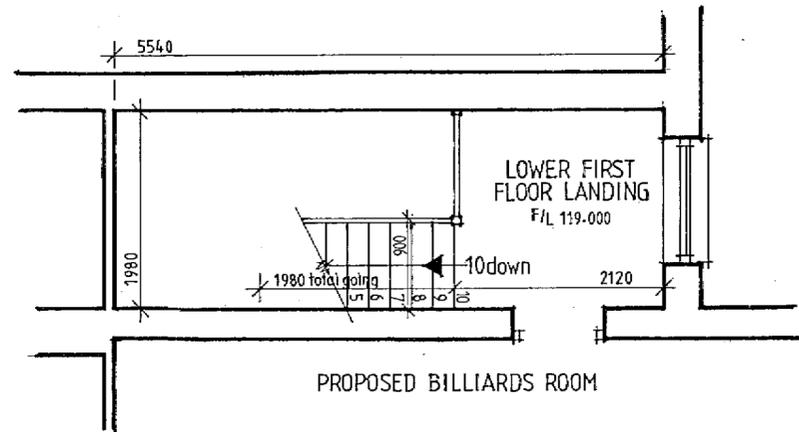
This document and its information is supplied without liability for errors or omissions and no part may be reproduced, used or disclosed except as authorised by contract or other written permission.

Do not scale from this drawing. Architects to be notified of any discrepancies. Verify relevant details and dimensions at the job before commencing work or preparing shop drawings.

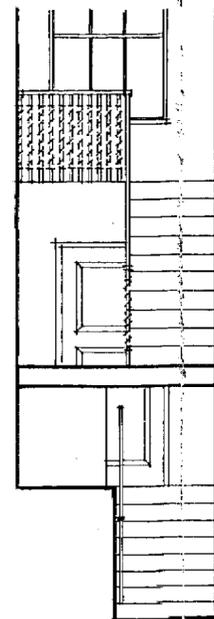
Any works shall comply with Building Regulations, Service Authorities and relevant Codes of Practices.

All products to be applied or installed in strict accordance with Manufacturer's printed detail.

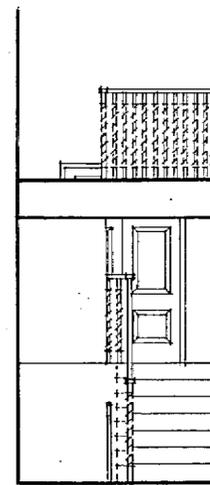
No site variation will be permitted without written confirmation from Head Office.



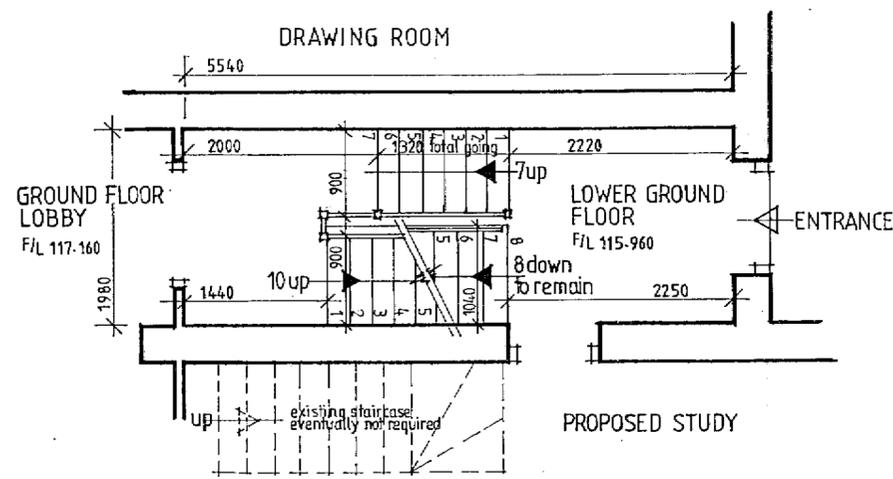
LOWER FIRST FLOOR PLAN



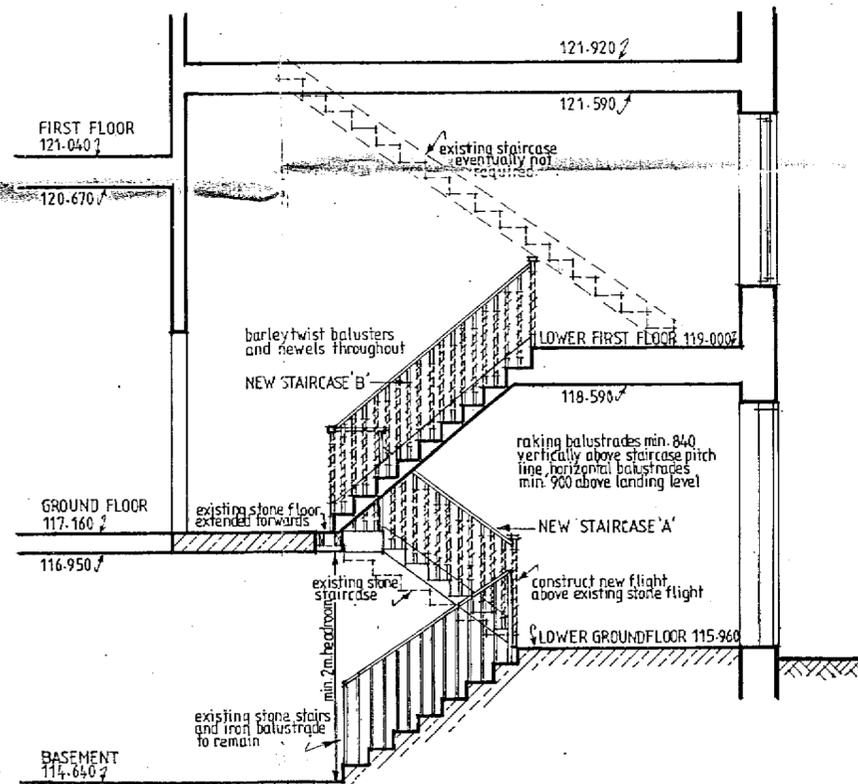
VIEW OF EXISTING STAIRS TO BASEMENT & PROPOSED FLIGHT TO LOWER FIRST FLOOR.



VIEW OF PROPOSED FLIGHT FROM LOWER GROUND FLOOR TO GROUND FLOOR.



GROUND FLOOR & LOWER GROUND FLOOR PLAN



STAIRCASE 'A' — 7 no. risers at 171mm. = 1200 total rise  
220mm. goings, approx. 38° pitch.  
STAIRCASE 'B' — 10 no. risers at 184mm. = 1840 total rise  
220mm. goings, approx. 40° pitch.

SIDE VIEW/SECTION OF STAIRCASES

REVISION	DATE	DETAILS	REV. BY
PREPARED/CHECKED BY		THOS. A. FOX. MBIAT.	DATE
			SEPTEMBER 1987

PROJECT  
NORTHAW PLACE,  
NORTHAW,  
HERTFORDSHIRE.

DRAWING TITLE  
HOUSE 1 — WEST WING,  
PROPOSED STAIRCASES.



ESSENDON HERTFORDSHIRE AL9 6AT  
TEL. HATFIELD (07072) 71111 TELEX 28222  
FAX GROUP 2 AND 3 (07072) 73003

SCALE	DRAWING No.	REVISION
1 : 50	H16/31	