
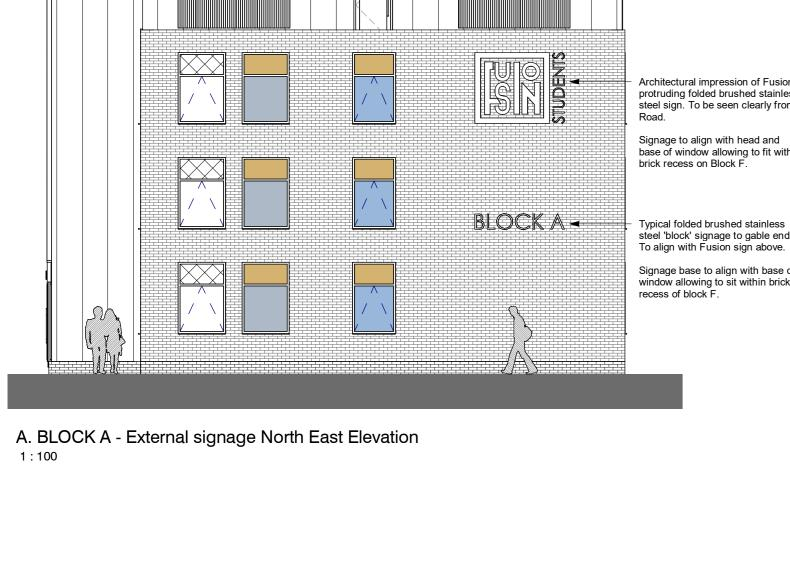


D. BLOCK F - External signage North East Elevation



F. External signage north east elevation






Visual representation of Block A north East Elevation



Visual representation of Block 'A-F' entrances



Visual representation of Block F north East Elevation



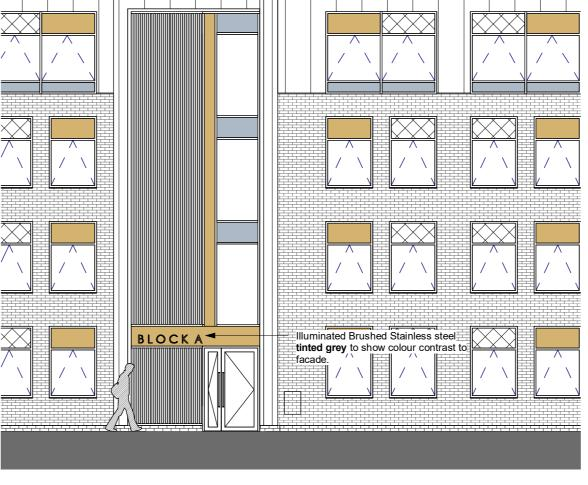
Visual representation of Gable end Block signage 'applicable to B & C only'



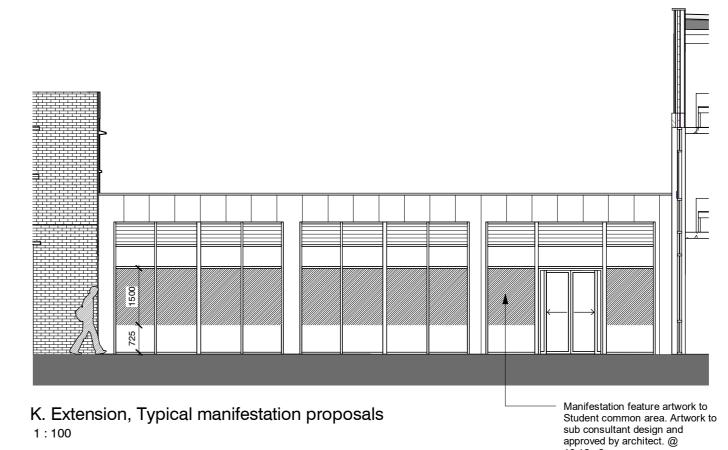
Visual representation of 'THE COMET HOTEL' sign. Final finish and sizing in keeping with original signage

Responsibility is not accepted for errors made by others in scaling from this drawing. All construction information should be taken from figured dimensions only.

M&E TO ADVISE ON LIGHTING / POWER PROVISIONS

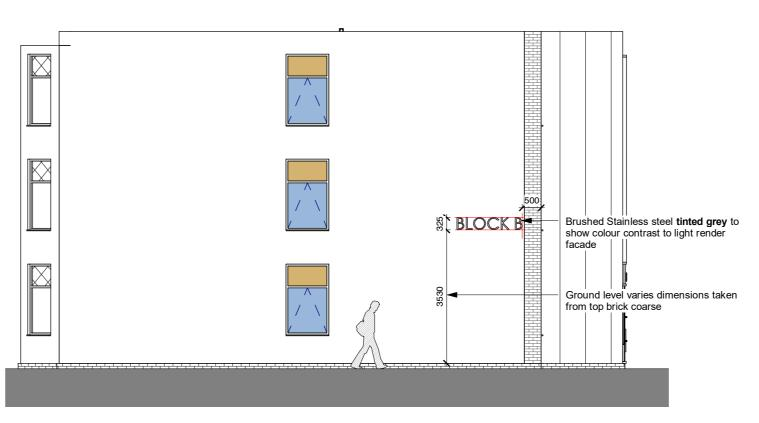


B. BLOCK A - External signage East Elevation (TYPICAL TO BLOCKS A TO F)




16.12m2 approx.





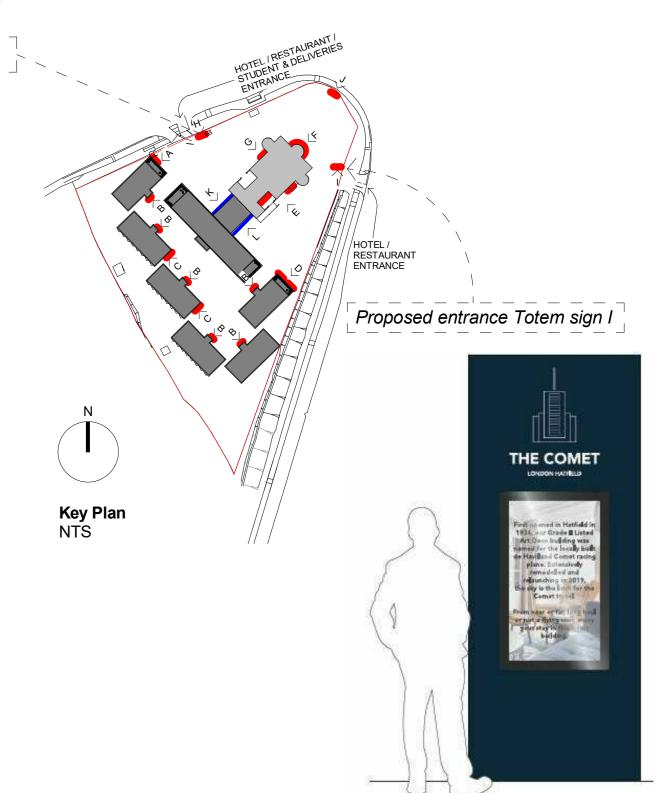
C. BLOCK B - External Signage South East Elevation (Typical Gable end signage BLOCK B & C)



Proposed entrance Totem sign H



E. External signage South East Elevation





G. External Signage North West Elevation

D3 C223 03.07.19 Visualisation view amended to correct font D3 C214 06.06.19 External signage amendments D3 C180 20.03.19 Refer to revision coulds for details S1 C87 09.07.18 First Issue

Comet Hatfield Construction Limited

CONSULTANT

REVISED BY

CHECKED BY RW

ORIGINATOR NO 150888

Hotel and Student Residential Comet Hotel Site

DRAWING TITLE **External Signage Proposals**

SUITABILITY STATUS S1:SUITABLE FOR As indicated @ A0 **CO-ORDINATION** PROJECT | ORIGINATOR | ZONE | LEVEL | TYPE | ROLE | CLASSIFICATION | NUMBER | REVISION COMET-STL-XX-00-DR-A-XXXX-20036

External Signage plan