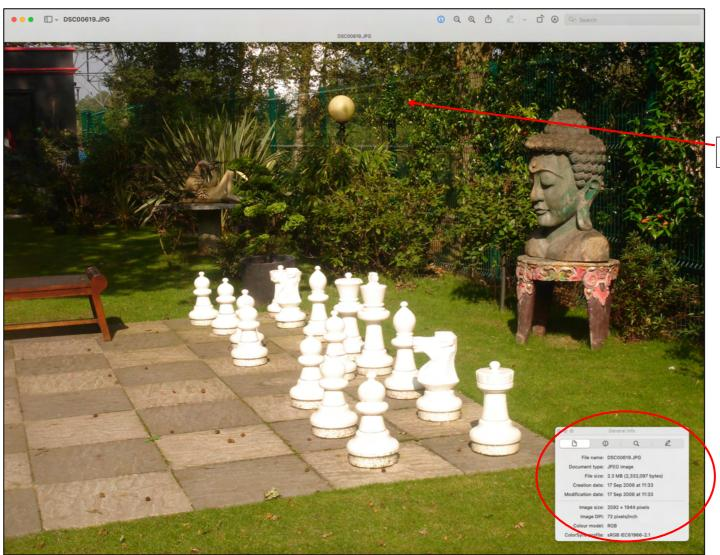
Schedule of Photographs of Outbuilding taken by Applicant

51 Kentish Lane, Brookmans Park, Hertfordshire, AL9 6NG

January 2022




Photograph 1: Outbuilding taken by Applicant on 17th September 2006 (Date of photograph visible from file information). At this time, the Appellant's rear garden was smaller in size and the boundary fence with No.53 is shown in the photograph. The Applicant subsequently purchased an additional strip of land from the neighbouring residential property at No.53 Kentish Lane to enlarge the rear garden.



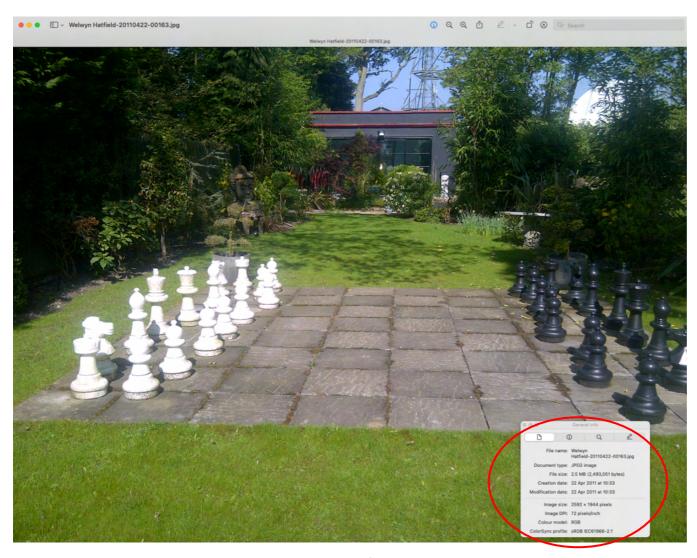
Photograph 2: Photograph taken by Applicant on 17th September 2006 (Date of photograph visible from file information). At this time, the Appellant's rear garden was smaller in size and the boundary fence with No.53 is shown in the photograph. The Applicant subsequently purchased an additional strip of land from the neighbouring residential property at No.53 Kentish Lane to enlarge the rear garden

Boundary fence with No.53



No boundary fence. Boundary fence with No.53 removed after purchase of additional garden land as per Land Registry document provided.

Photograph 3: Photograph taken by Applicant on 22nd April 2011 (Date of photograph visible from file information) after the Applicant had purchased an additional strip of land from the neighbouring residential property at No.53 Kentish Lane to enlarge the rear garden.



Photograph 4: Photograph taken by Applicant on 22nd April 2011 (Date of photograph visible from file information) after the Applicant had purchased an additional strip of land from the neighbouring residential property at No.53 Kentish Lane to enlarge the rear garden.



Photograph 5: Outbuilding in Autumn 2017