This drawing is the copyright of HNW Architects Ltd Registered No. 3589904

All dimensions must be verified on site prior to construction.

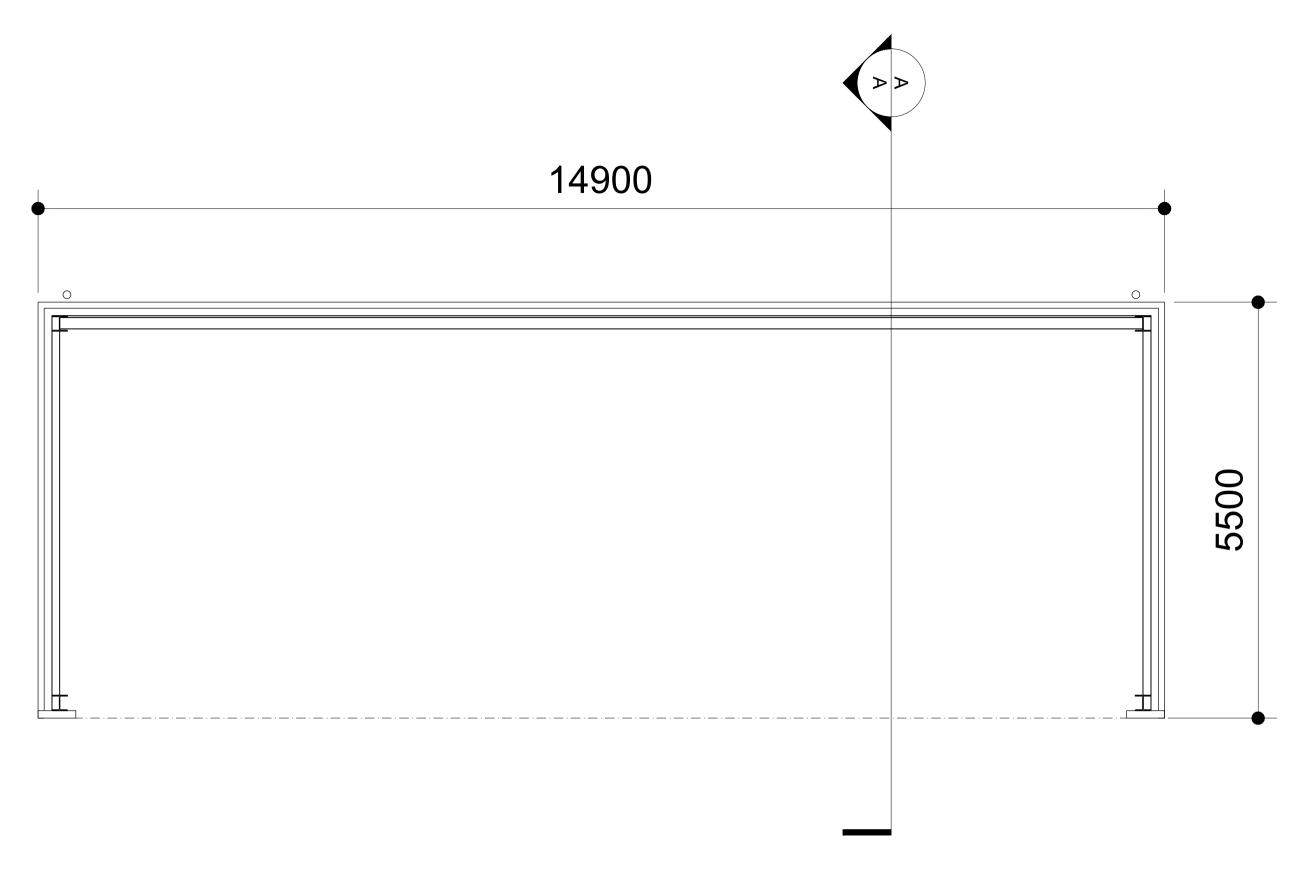
Do not scale this drawing except for Planning Application purposes.

Ordnance Survey Licence No. 100000200

Only PDF issues of this drawing are controlled. All other formats of this drawing {e.g. .dwg Autocad or .rvt Revit files} are un-controlled and are used at your own risk.

This drawing must not be copied, transmitted or passed to a third party, without written consent.

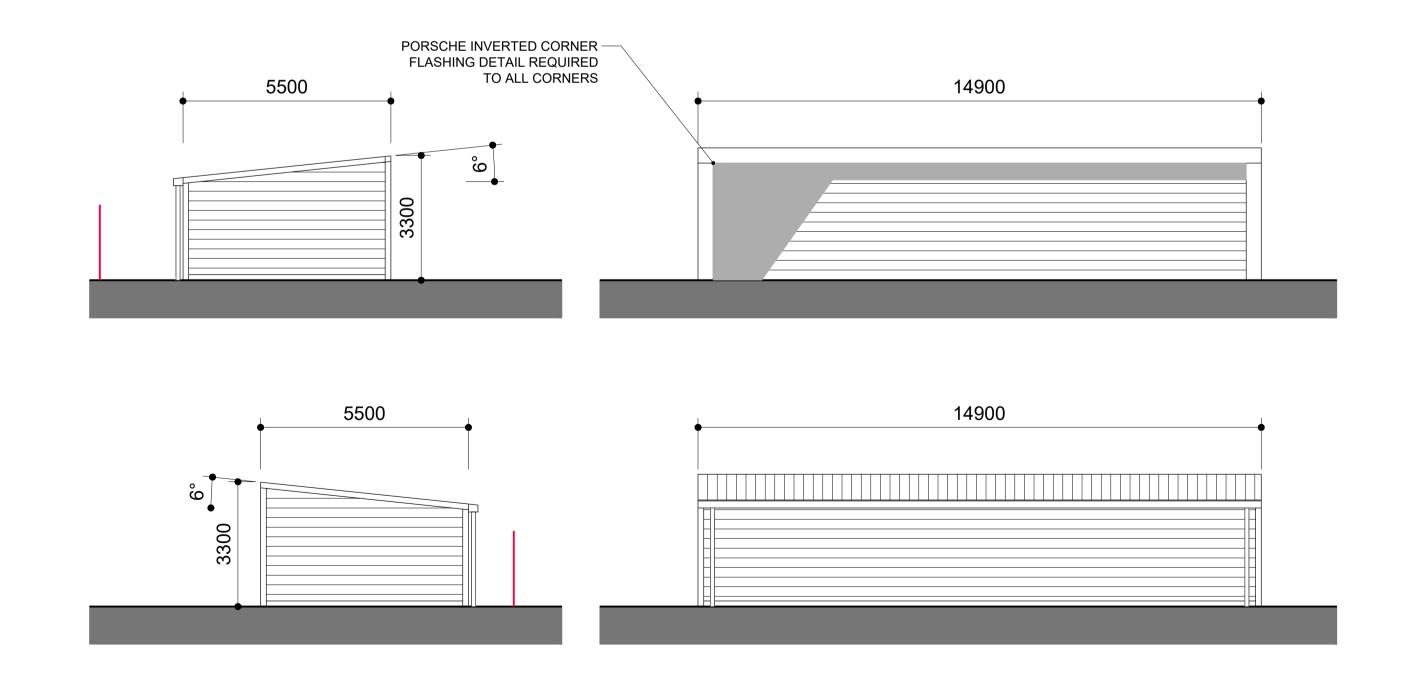
Rev		Amendments	by	chkd	Date
P1	FIRST ISSUE		DP	SD	13/02/22



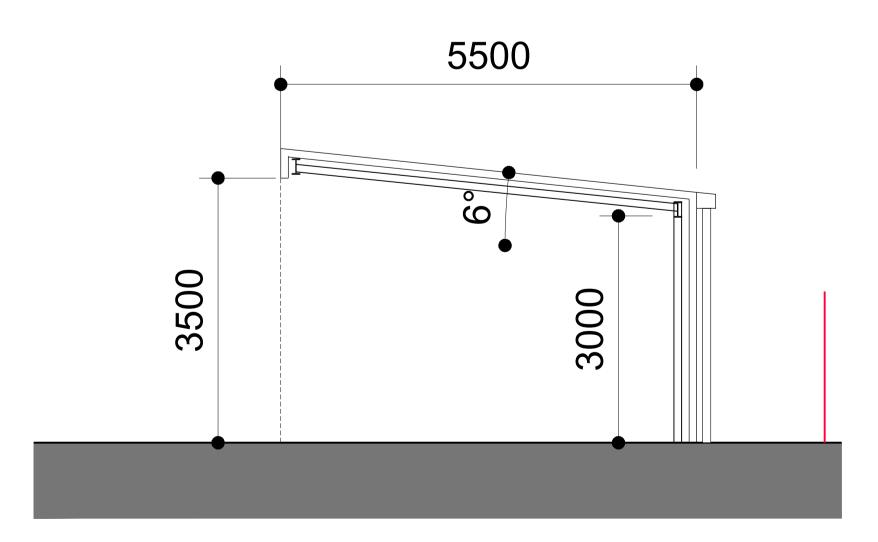
PLAN SCALE 1:50

**ELEVATIONS** 

SCALE 1:100



INVERTED CORNER FLASHING DETAIL



SECTION SCALE 1:50

